Clouds and precipitation: From models to forecasting



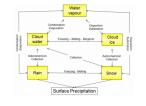
Richard Forbes ECMWF Research Department <u>richard.forbes@ecmwf.int</u>

Thanks to Tim Hewson, Ivan Tsonevsky, Thomas Haiden, Peter Bechtold

Outline

Clouds and Precipitation: From models to forecasting


This seminar will (hopefully!) help you to ...



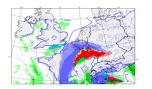
• describe how cloud and precipitation is represented in the ECMWF global model.



 recognise some of the strengths and weaknesses of the forecast cloud/precipitation.



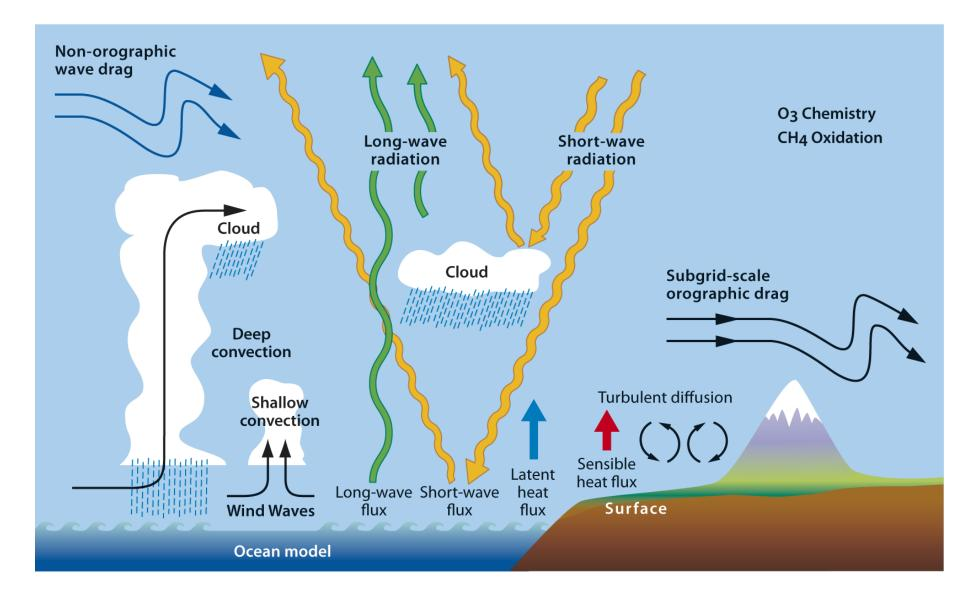
 interpret cloud and precipitation related forecast products.



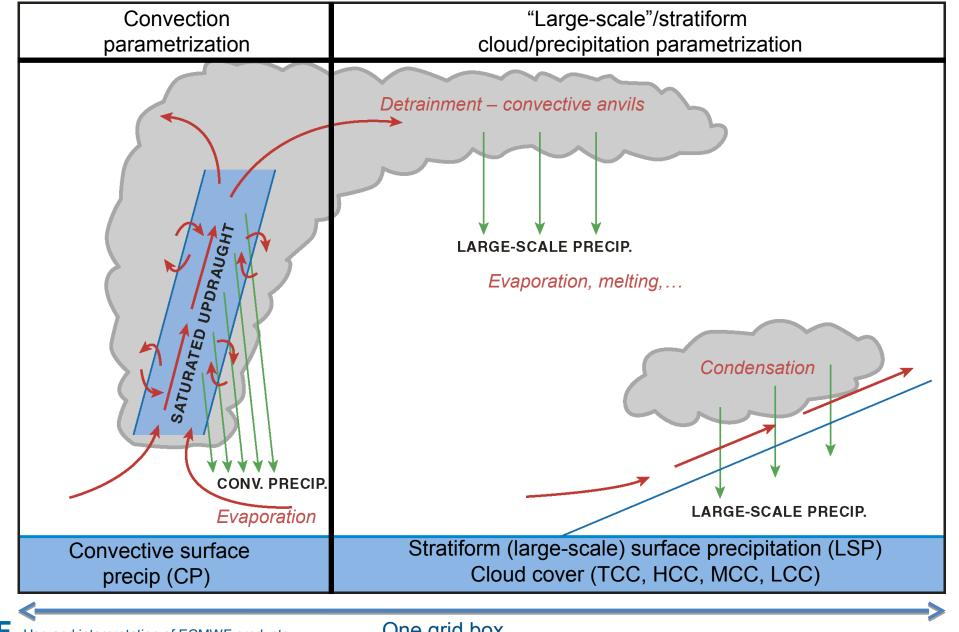
learn about recent developments
 from a forecast users perspective ...

1. How are cloud and precipitation represented in the ECMWF model?

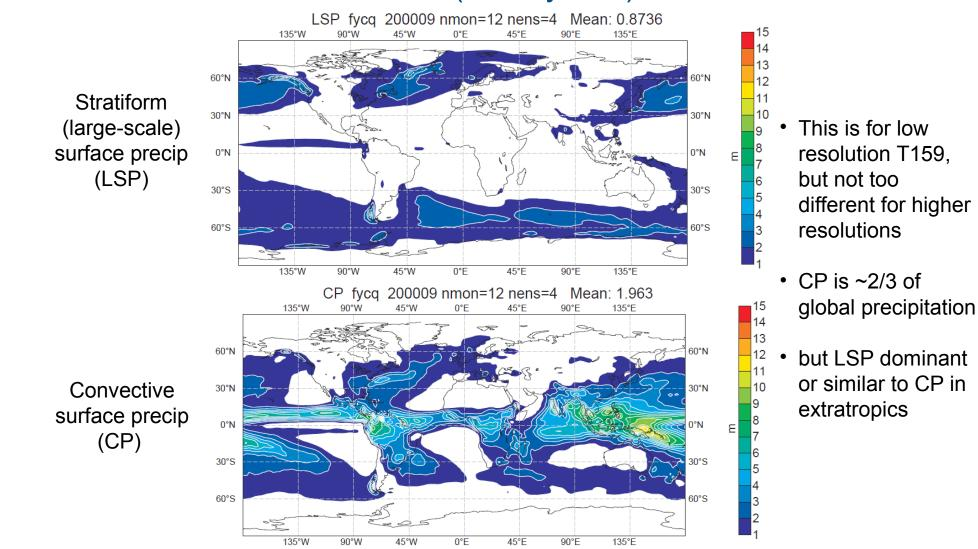
Parameterized processes in the ECMWF model



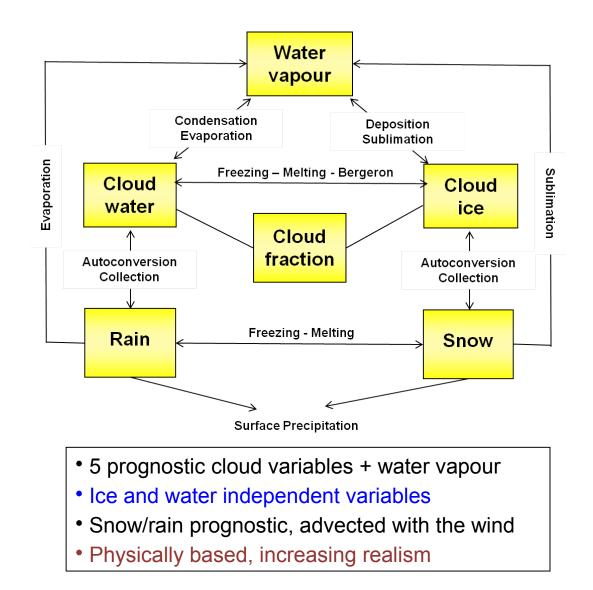
Convective and stratiform precipitation and clouds



Global annual mean surface precipitation LSP/CP (IFS Cy40r1)

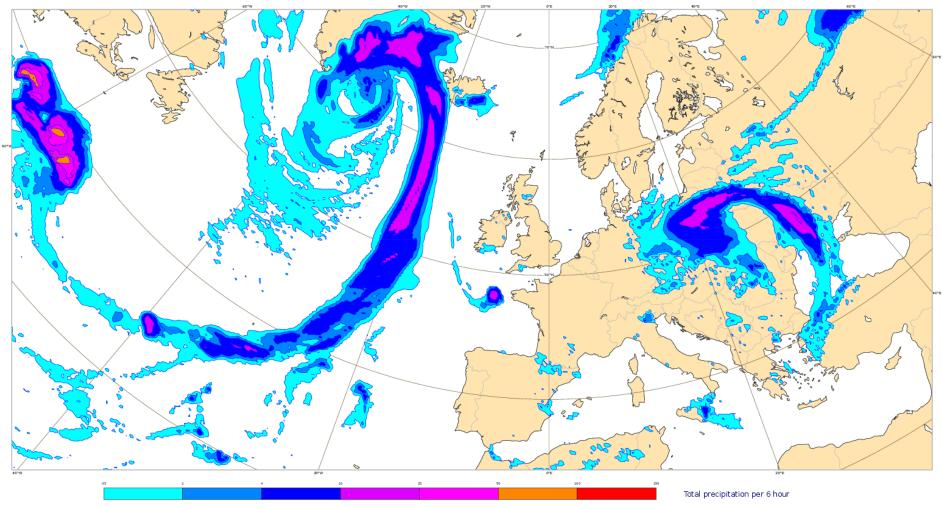


IFS stratiform cloud scheme



Example 6 hour precipitation accumulation Forecast for Wed 5 October 2016

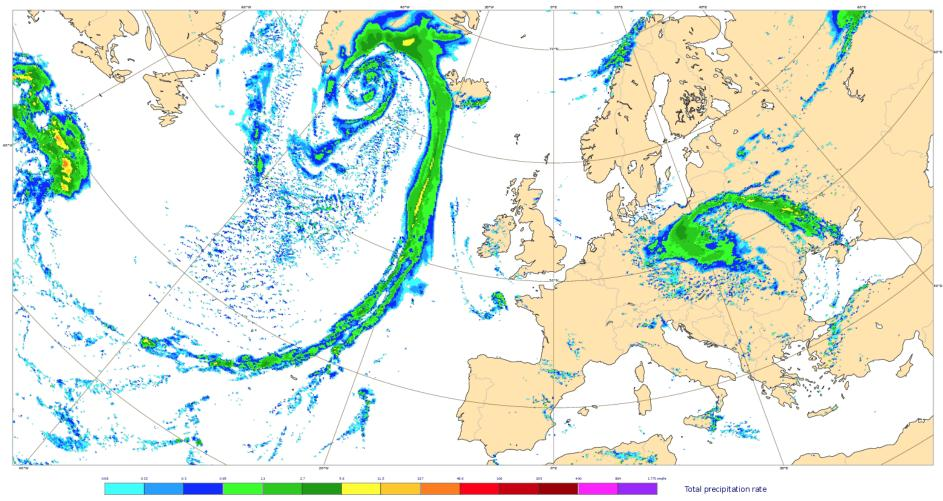
Untitled - Tuesday 4 Oct 2016, 00 UTC VT Wednesday 5 Oct 2016, 12 UTC Step 36 © ECMWF 2016



Precipitation Accumulation: Large-scale rain + convective rain + large-scale snow + convective snow

Example precipitation rate Forecast for Wed 5 October 2016 12Z

Untitled - Tuesday 4 Oct 2016, 00 UTC VT Wednesday 5 Oct 2016, 12 UTC Step 36 © ECMWF 2016

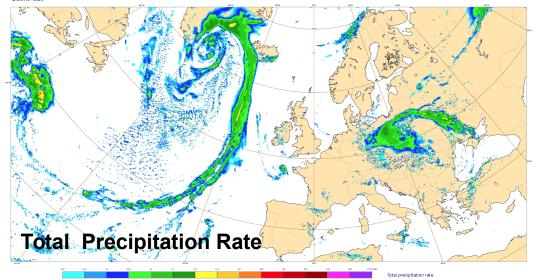


Precipitation Rate: Large-scale rain + convective rain + large-scale snow + convective snow

Precipitation rate and type example: 12 UTC Wed 5 October

initation type for precipitation rate more than 0.1 mr

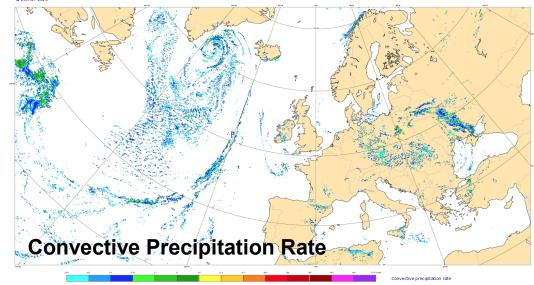
Untitled - Tuesday 4 Oct 2016, 00 UTC VT Wednesday 5 Oct 2016, 12 UTC Step 36 © ECMWF 2016



terester de la colo une vit wedresdey sont 2016. 12 UIT site de la companya de la colo une vit wedresdey sont 2016. 12 UIT site de la companya de la colo une vit wedresdey sont 2016. 12 UIT site de la companya de la colo une vite de la colo une v

Untitled - Tuesday 4 Oct 2016, 00 UTC VT Wednesday 5 Oct 2016, 12 UTC Step 36 © ECMWF 2016

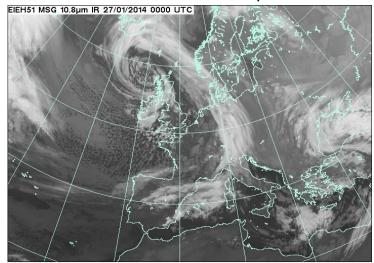
Stratiform Precipitation Rate



ECMWF Use and interpretation of ECMWF products

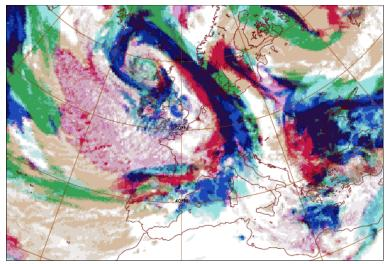
Cloud: 00Z Monday 27 January 2014

Meteosat IR 10.8µm

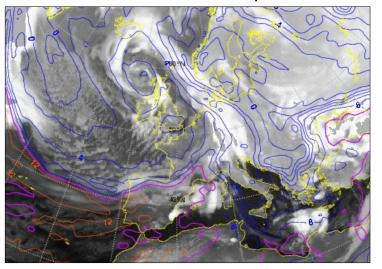


IFS cloud product (Low, Med, High and mixed)

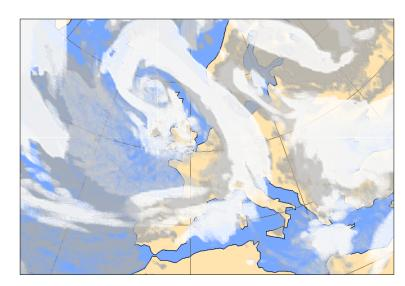
Low L+M Medium M+H High H+L H+M+L clouds




IFS Pseudo-IR 10.8µm

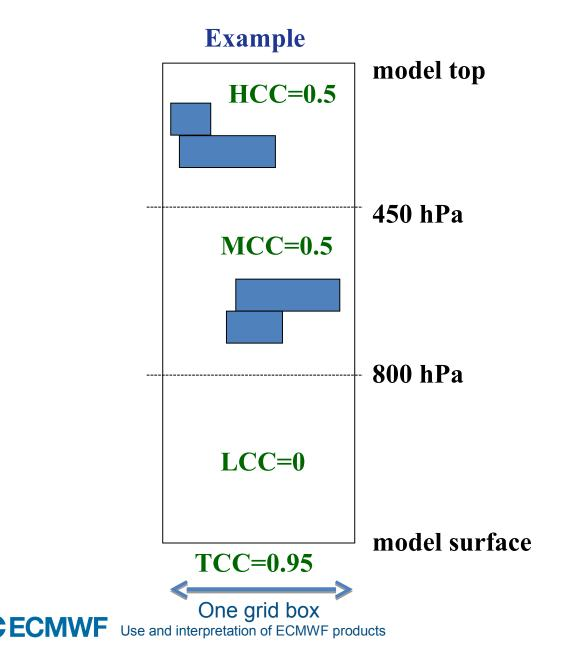


ECcharts IFS cloud product (Low, Med, High)





Cloud overlap



- TCC (total cloud cover). Model level clouds are integrated from surface to top of the atmosphere with overlap assumptions **based on global observations** (degree of randomness depends on distance between layers)
 - HCC (high level cloud cover). Integrated from top to 450 hPa.
 - MCC (medium level cloud cover). Integrated from 450 to 800 hPa.
 - LCC (low level cloud cover).
 Integrated from 800 hPa to surface.
 - TCC <= LCC+MCC+HCC

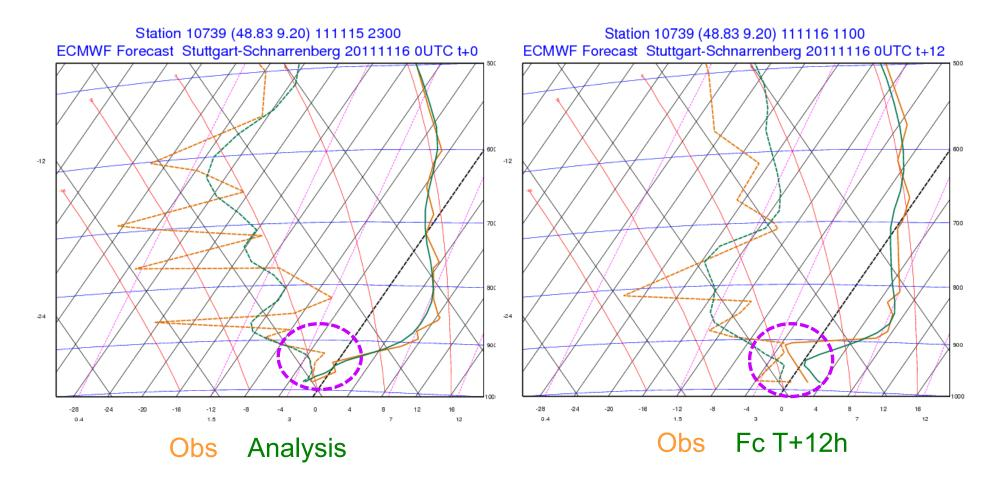
2. Difficult situations for cloud and precipitation forecasts

Some of the difficult cloud problems for forecast models...

- Boundary layer cloud (e.g. high pressure situations). Impact on 2m temperatures.
- 2. Supercooled liquid topped boundary layer cloud. Impact on 2m temperatures, particularly higher latitudes
- 3. Snowfall in marginal situations the melting layer
- 4. Winter precipitation type freezing rain

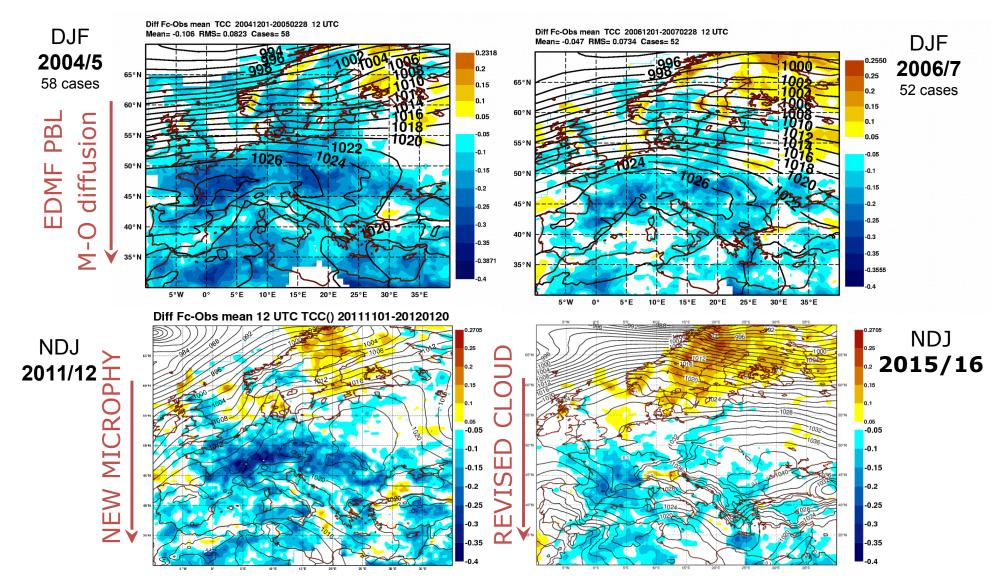
5. Fog

(1) Low cloud cover: Too little in fog rising to stratocumulus example Sounding Stuttgart 16 Nov, 2011 Too little cloud cover leads to warm bias in central Europe.

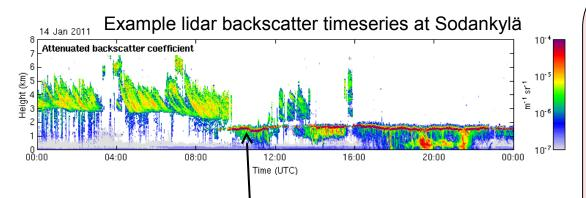


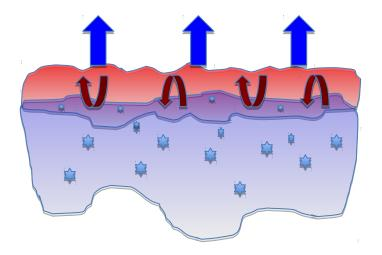
Fog rising developing into stratocumulus deck could not be properly represented

(1) Low cloud cover: 36h forecast versus SYNOP observation (for high pressure days over Europe during winter)



(2) Boundary layer cloud and super-cooled liquid water Commonly observed in the atmosphere

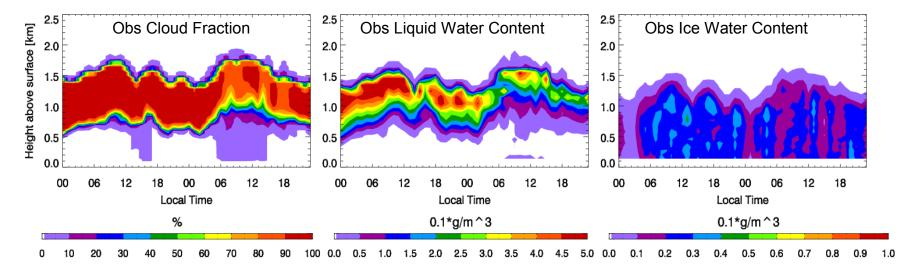




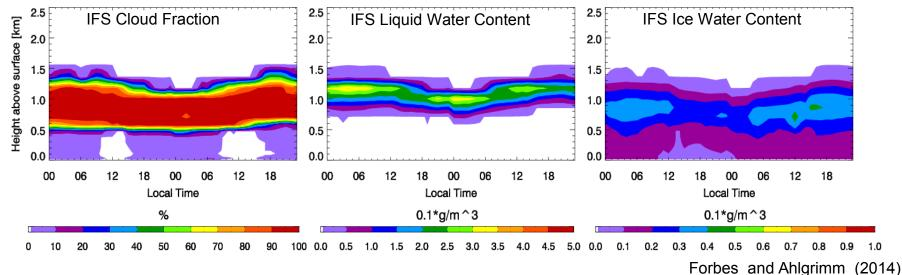
- Super-cooled liquid water (SLW) cloud frequently occurs in atmosphere as observed from aircraft & remote sensing.
- Radiatively important and can increase cloud lifetime (liquid drops suspended, ice crystals grow and fall out)
- Fine balance between turbulent production of water droplets, nucleation of ice, deposition growth and fallout.
- Difficult for models uncertainties in turbulent mixing, ice microphysics, vertical resolution...
- Can impact 2m temperatures

(2) Boundary layer cloud and supercooled liquid water

Arctic cloud case study (MPACE) - typical of SLW topped cloud with ice fallout

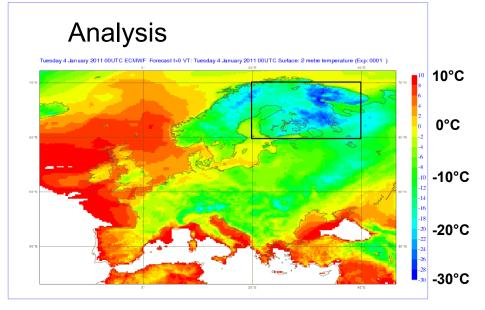


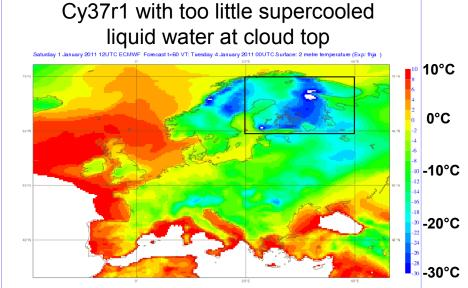
Cy37r3 (2011) – more supercooled liquid water at cloud top with ice fallout



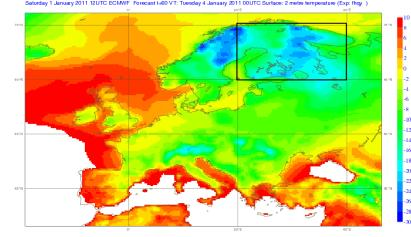
ECMWF Use and interpretation of ECMWF products

(2) Boundary layer cloud and supercooled liquid water Cold T2m bias in weakly forced mixed-phase 00Z 4 Jan 2011 over Finland





Cy37r3 with more realistic supercooled liquid water at cloud top

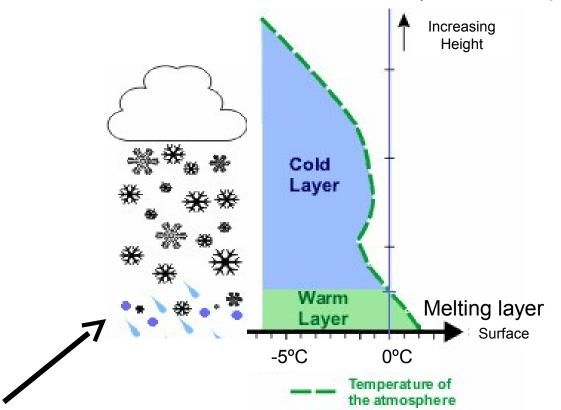


(3) Snowfall in marginal situations



(3) Snowfall in marginal situations: Melting layer

Melting layer often ~ few hundred metres thick In drier air, snow melts at $T > 0^{\circ}C$ (due to evaporative cooling)



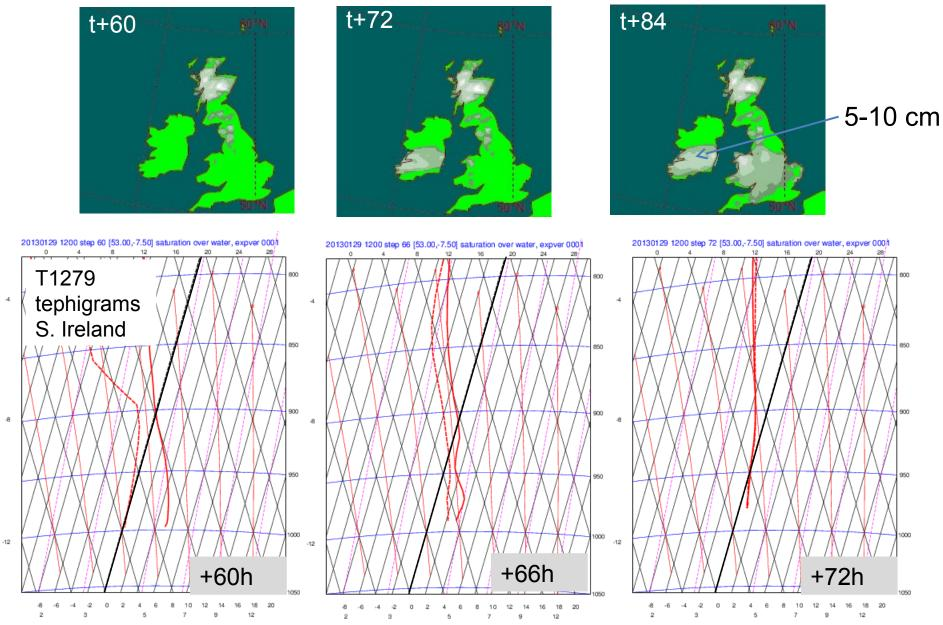
Sleet in melting layer:

Reality = melting particles, liquid surrounding an ice core In the model = snow gradually transferred to rain variable

(3) Snowfall in marginal situations

CECMWF

Ireland 01 Feb 2013. Snow depth forecast from basetime 12Z on 29 Jan



© ECMWF February 2017

(3) Snowfall in marginal situations

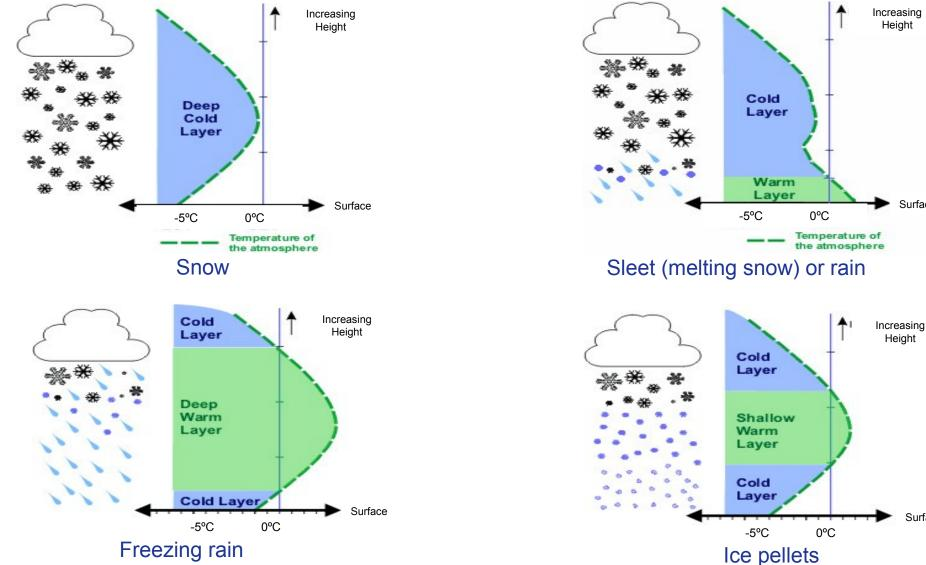
- Difficult to get right. A difference of 1 or 2°C makes all the difference between snowfall and rainfall (e.g. errors in large scale flow, surface too cold, precipitation rate incorrect)
- In the model, sleet (melting snow particles) is represented by a mix of rainfall and snowfall. Halfway through the melting layer will be 50% snowfall and 50% rainfall. NOTE: IFS diagnostics TP=totalprecip=(rainfall+snowfall), SF=snowfall
- Once on the ground and temperatures greater than zero, surface snow often takes too long to melt (recognised problem in the ECMWF model)



Winter precipitation type (Freezing rain)

ECMWF Use and interpretation of ECMWF products

Precipitation type – a diagnostic from the IFS rain / snow / wet snow / mix rain-snow / ice pellets / freezing rain



Height

Surface

Height

Surface

New precipitation diagnostics (in Cy41r1, May 2015)

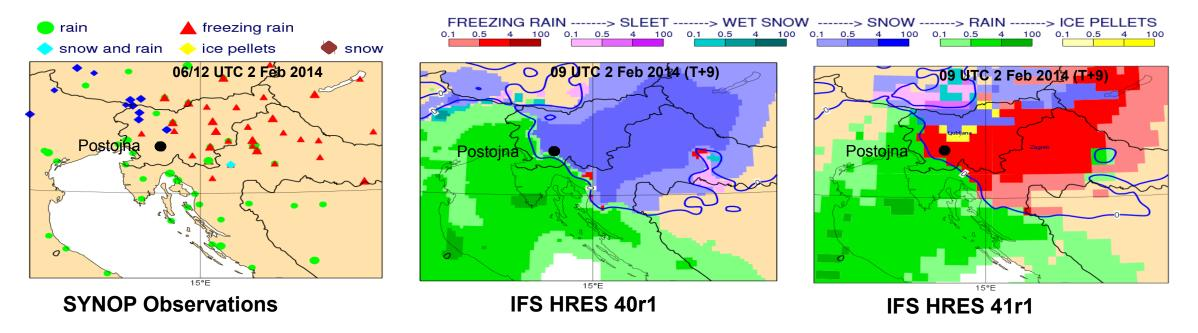
Precipitation type (valid at a particular time) (*ptype*) ٠ (=1) Rain $T2m > 0^{\circ}C$, liquid mass more than 80% (=7) Mixed rain/snow T2m > 0°C, liquid mass >20% and <80% (=6) Wet snow $T2m > 0^{\circ}C$, liquid mass less than 20% (=5) Snow $T2m < 0^{\circ}C$ "dry" snow (=3) Freezing rain $T2m < 0^{\circ}C$ supercooled rain from melted particles aloft (=8) Ice pellets $T2m < 0^{\circ}C$ refrozen from partially melted particles aloft (Note: height of (uppermost) freezing level (*deg0l*) diagnostic also available) (Graupel/Hail not available) Instantaneous precipitation rates (valid at a particular time) ٠ Stratiform (large-scale) rainfall rate, and snowfall rate (*lsrr, lssfr*) Convective rainfall rate, and snowfall rate (*crr, csfr*) Maximum and minimum total precipitation rates in the last 3 hours/6 hours ٠ (*mintpr3,maxtpr3, mintpr6,maxtpr6*)

Predicting high-impact freezing rain events

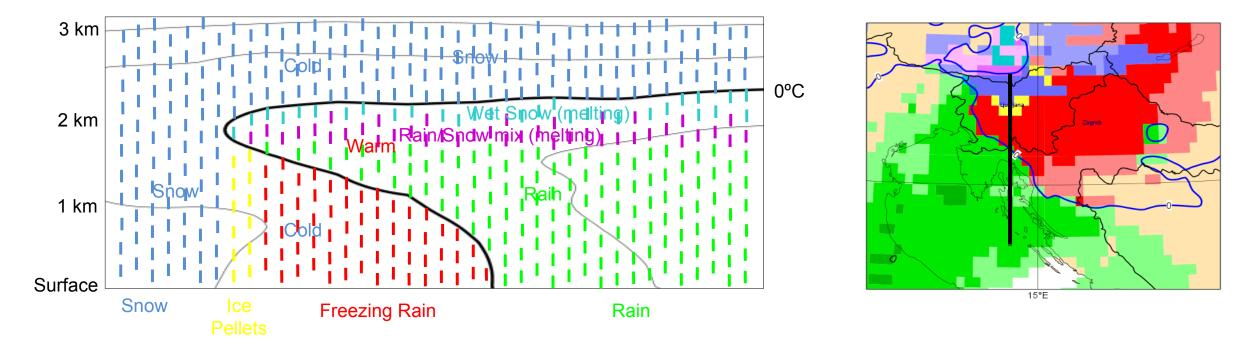
- Case Study: Slovenia/Croatia 02 Feb 2014
- Freezing rain caused severe disruption and damage, tranports/power/forests...
- IFS physics at the time (40r1) not able to predict
- New physics in 41r1 allows prediction of freezing rain events
- Evaluation in HRES/ENS shows potential for useful forecasts
- Article in EC Newsletter Autumn 2014 (but note results below are with new rain freezing physics)



ECMWF Newsletter 141

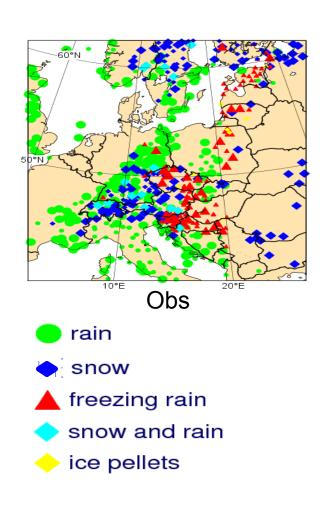


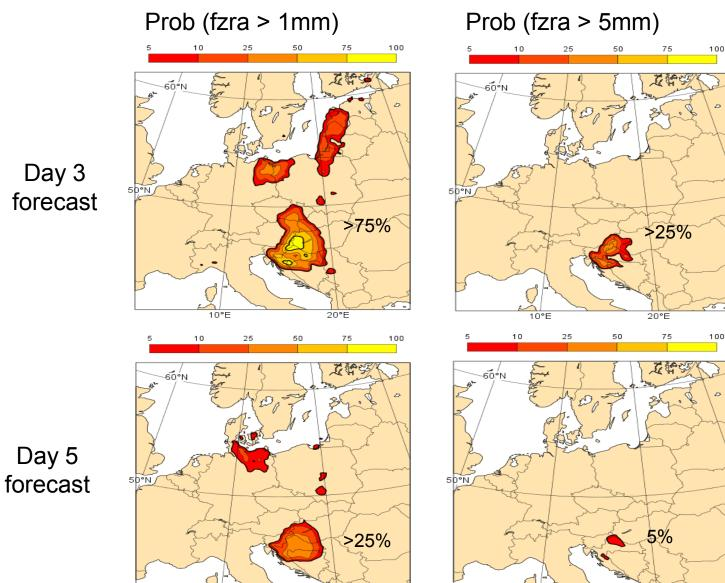
Schematic cross-section (front with elevated warm layer)





Probability of freezing rain accumulation from the IFS ensemble Case Study: 02 Feb 2014





20°E

10°E

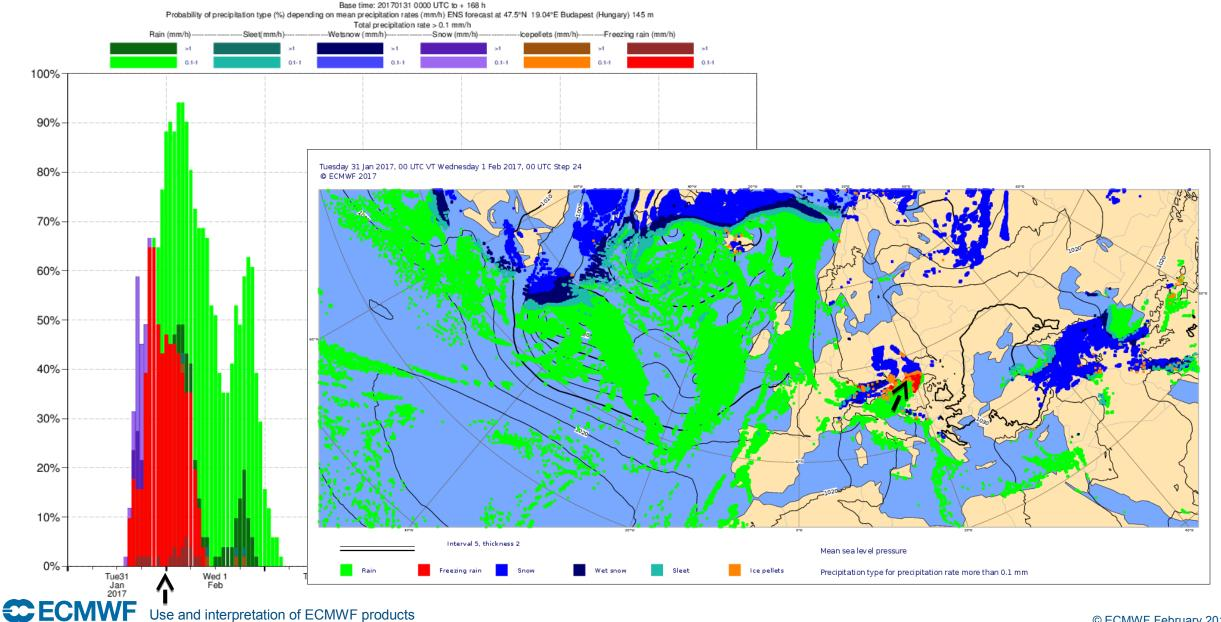
<u>__/</u> 10°E

ECMWF Use and interpretation of ECMWF products

_ ___. February 2017

20°E

Ensemble probability of precipitation type time sequence Budapest, 00Z 31 Jan 2010



© ECMWF February 2017

Visibility and Fog



Prediction of severe weather: Visibility/Fog

isibility – new diagnostic in IFS Cy41r1 (May 2015-)

- 1. Background aerosol seasonally varying climatology currently Tegen et al. 1997
- 2. Rain and snow precipitation
- 3. Cloud liquid water/ice (i.e. fog)
- 4. Visibility is calculated using an exponential scattering law and a visual range defined by a fixed liminal contrast of 0.02 based on extinction due to clean air, aerosol, cloud and precipitation

Many limitations!

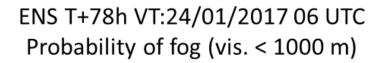
"Fixed aerosol" – will change to MACC-based aerosol climatology with RH-dependent size distribution (IFS Cy43r3). Use of prognostic aerosol in MACC at some point in the future...

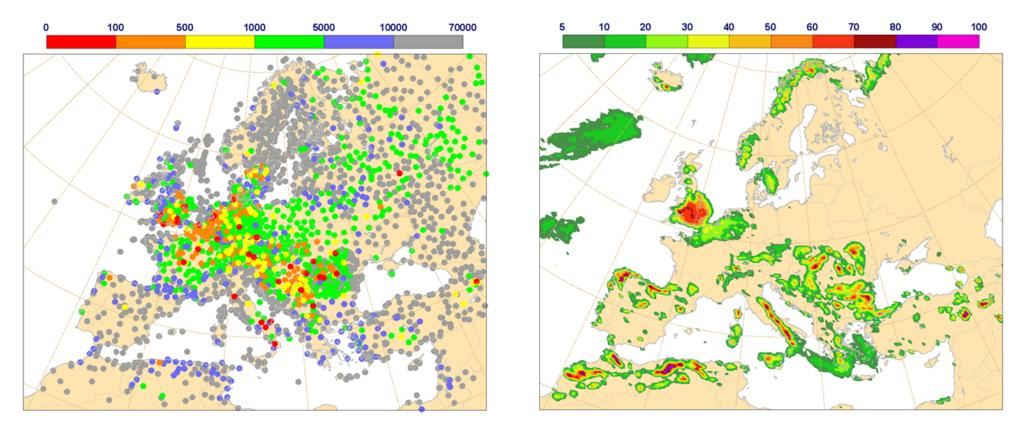
Fixed particle size for cloud and precipitation particles (single moment microphysics), could introduce variable (diagnostic) particle size distributions

Relatively low resolution – orography, 10m lowest model level, correct physics??? (turbulence, microphysics, radiation interactions...)

Prediction of severe weather: Visibility/Fog Case study: 24 Jan 2017, 3 day probability forecast from IFS ensemble

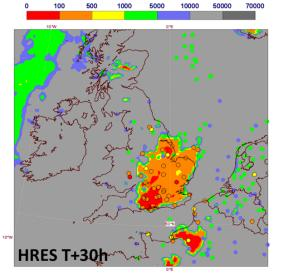
Visibility OBS 24/01/2017 06 UTC



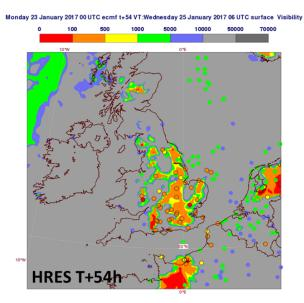


Prediction of severe weather: Visibility/Fog Case study: 06 UTC, 25 Jan 2017

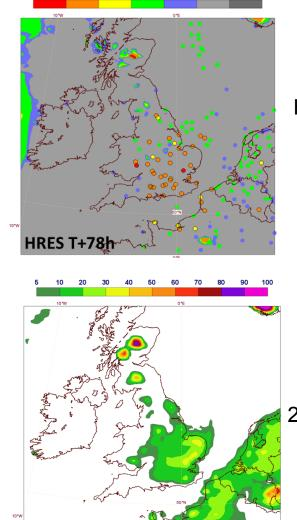
Tuesday 24 January 2017 00 UTC ecmf t+30 VT:Wednesday 25 January 2017 06 UTC surface Visibility



HRES 1 day forecast Good prediction of fog

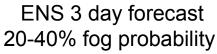


HRES 2 day forecast Less good, some indication of fog



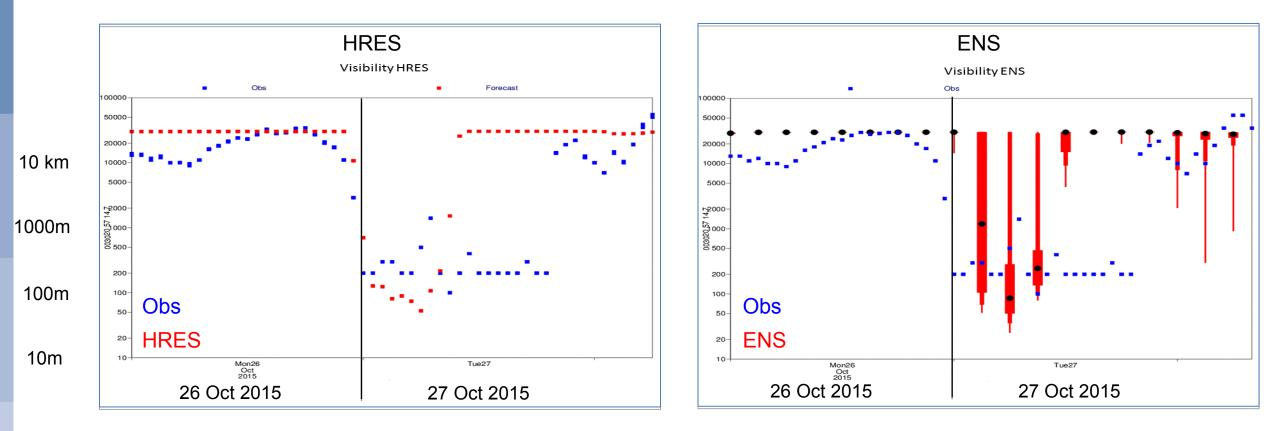
ENS T+78h

HRES 3 day forecast No fog predicted

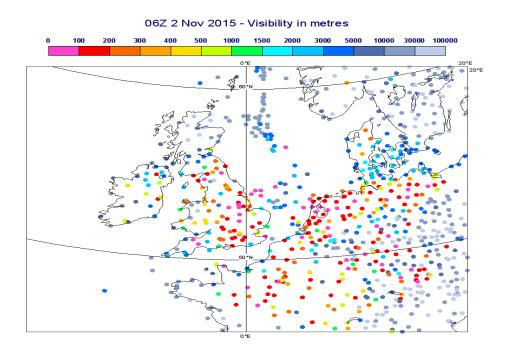


Prediction of severe weather: Visibility/Fog Case study: 27 Oct 2015 - Fog in southern Sweden

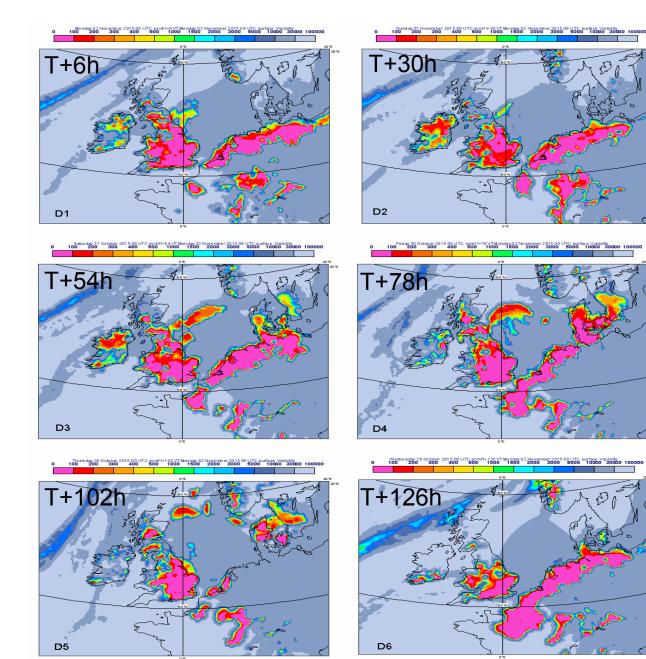
- Onset well predicted by HRES, but clears too early
- ENS shows spread early on but also doesn't capture the fog staying later in the day



Prediction of severe weather: Visibility/Fog Case study: 02 Nov 2015, 06 UTC



- In this case, indication of widespread fog event out to 6-day forecast
- Not always the case!
- Some regions missed
- Visibilities a bit too low in fog





Summary

Clouds and Precipitation: From models to forecasting

What we covered...

- 1. Overview of parametrization of cloud and precipitation in the IFS
- 2. Some of the difficult "stratiform" cloud/precip regimes for the model low cloud, mixed-phase, melting layer, fog
- 3. New diagnostics
 - Precipitation type Melting snow, freezing rain
 - Visibility / fog
 - Ensemble probabilities most useful in medium-range
 - Feedback welcome!!!

Thank you for listening! Questions? Feedback?